
ArcGIS Web Map PIN 0520-86-4367





Green: Band_2

Blue: Band_3



CCGIS - TAX MAPPING CCGIS CCGIS







Public Tax Records <u>EMAIL</u>

Property Information Mini-Sheet

Click for Tax Sheet

| Tax Rate | Tax Records | General Info | Phone Numbers | Real Estate | Personal | GIS Mapping | Electronic Pmts | County |

Date: 08/31/2018 COUNTY OF CUMBERLAND Tax Year: 2018 Time: 10:36:09

Parcel ID: 0520-86-4367- TaxYear: 2018 Go

Owner Name(s): N C DEPT OF TRANSPORTATION

Owner Address: 1546 MAIL SERVICE CTR RALEIGH NC 27699-1549

Situs Address: 000452 COVE CREEK PL FAY

Taxing District: 1000 FAYETTEVILLE

Tax Bill Number: 2354933

Old Parcel ID:

Property Class: EXEMPT Neighborhood: 0215 SF10 -

Frontage: 10.00 **Depth:** 164.69

Map & Sheet: 0520-12 **Plat Book & Page:** 0037 -0071

Legal Description: PT LOT 46 COLLEGE LAKES PT E SEC 10 (0.12 AC)0

Parcel Taxable Value: (REVALUATION 2017)

Total Land Building Misc. Date Appraised: 3,600.00 0.00 0.00 0.00 01/01/2017

Land Assessment:

Land UseLand UnitsLand TypeLand RateLand ValueRURAL ACREAGE0.12AC30,000.003,600.00

(A max of 5 sales can be shown)

Sale History Data:

Deed Book Deed Page Sale Date Sale Price 07640 00589 07/10/2007 0.00 07640 00586 07/10/2007 0.00 02813 00383 03/12/1981 0.00

(A max of 10 improvements can be shown)

Miscellaneous Improvements:

Description Type Unit Number of Units

NO DATA FOUND

Choose the Building to Display: 00 Get Building Info

Building Characteristics

Building #: 00 OF 00 # of Stry

Improvement Type:NO DATA FOUND

Quality Grade: Actual Year Built:

Foundation: Exterior: Heat Method: Heat Source:

Roof Type: Cover:

5-Fix Baths: 4-Fix Baths: 2-Fix Baths: Extra Fix:

Bedrooms: Fireplaces: Air Cond: Condition:

Click for Tax Sheet

Personal Property Search for N C DEPT OF TRANSPORTATION Go


| Tax Rate | Tax Records | General Info | Phone Numbers | Real Estate | Personal | GIS Mapping | Electronic Pmts | County |

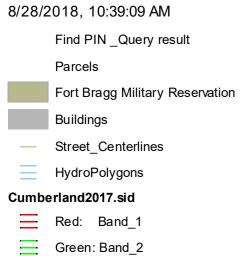
Disclaimer:

The public information contained herein is furnished as a public service by the Cumberland County Tax Administration Office. The Cumberland County Tax Administration Office makes **no warranties**, either expressed or implied, concerning the accuracy, completeness, reliability, or suitability of the information for any other particular use. Furthermore, the Cumberland County Tax Administration Office assumes **no liability** associated with the use or misuse of said information.


ERROR

ArcGIS Web Map PIN 0520-86-5421





Blue: Band_3



CCGIS - TAX MAPPING CCGIS CCGIS







Public Tax Records <u>EMAIL</u>

Property Information Mini-Sheet

Click for Tax Sheet

 $\mid \underline{Tax\ Rate}\mid \underline{Tax\ Records}\mid \underline{General\ Info}\mid \underline{Phone\ Numbers}\mid \underline{Real\ Estate}\mid \underline{Personal}\mid \underline{GIS\ Mapping}\mid \underline{Electronic\ Pmts}\mid \underline{County}\mid$

Date: 08/31/2018 COUNTY OF CUMBERLAND Tax Year: 2018 _____ Time: 10:35:21

Parcel ID: 0520-86-5421- TaxYear: 2018 Go

Owner Name(s): N C DEPT OF TRANSPORTATION

Owner Address: 1546 MAIL SERVICE CTR RALEIGH NC 27699-1549

Situs Address: 000450 COVE CREEK PL FAY

Taxing District: 1000 FAYETTEVILLE

Tax Bill Number: 2354941

Old Parcel ID: 0520-86-4354-

Property Class: EXEMPT

Neighborhood: 4075

Zoning: SF10 -

Frontage: 43.79 **Depth:** 164.69

Map & Sheet: 0520-12 **Plat Book & Page:** 0037 -0071

Legal Description: 450 COVE CREEK PLACE LT 47 COL LAKES PT E SEC 10

Parcel Taxable Value: (REVALUATION 2017)

Total Land Building Misc. Date Appraised: 18,750.00 0.00 0.00 0.00 01/01/2017

Land Assessment:

Land UseLand UnitsLand TypeLand RateLand ValueRURAL LOT1.50LT12,500.0018,750.00

(A max of 5 sales can be shown)

Sale History Data:

Deed Book	Deed Page	Sale Date	Sale Price
07648	00338	07/18/2007	125,000.00
06265	00743	09/10/2003	106,500.00
03204	00608	09/15/1986	0.00
03166	00497	06/02/1986	56,500.00
03038	00623	12/01/1984	58,000.00

(A max of 10 improvements can be shown)

Miscellaneous Improvements:

Description Type Unit Number of Units

NO DATA FOUND

Choose the Building to Display: 00 Get Building Info

Building Characteristics

Building #: 00 OF 00 # of Stry

Improvement Type:NO DATA FOUND

Quality Grade: Actual Year Built:

Foundation: Exterior: Heat Method: Heat Source:

Roof Type: Cover:

5-Fix Baths: 4-Fix Baths: 2-Fix Baths: Extra Fix:

Bedrooms: Fireplaces: Air Cond: Condition:

Click for Tax Sheet

Personal Property Search for N C DEPT OF TRANSPORTATION Go

| Tax Rate | Tax Records | General Info | Phone Numbers | Real Estate | Personal | GIS Mapping | Electronic Pmts | County |

Disclaimer:

The public information contained herein is furnished as a public service by the Cumberland County Tax Administration Office. The Cumberland County Tax Administration Office makes **no warranties**, either expressed or implied, concerning the accuracy, completeness, reliability, or suitability of the information for any other particular use. Furthermore, the Cumberland County Tax Administration Office assumes **no liability** associated with the use or misuse of said information.

ERROR